

About Prague

- Administrative, economic and educational center
- 496 km², 1,2 mil. inhabitants
- UNESCO Heritage site
- 59 km metro (underground) network, 3 lines
- 142 km tramway (streetcar) network
- 834 km bus network (incl. BRT lines)
- About 1,2 bill. passengers in PT/year



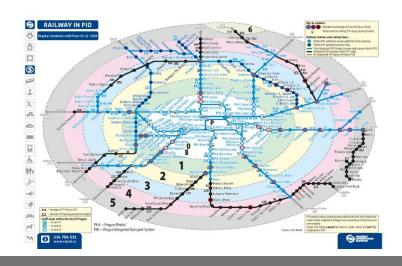
Improvement of the transportation system

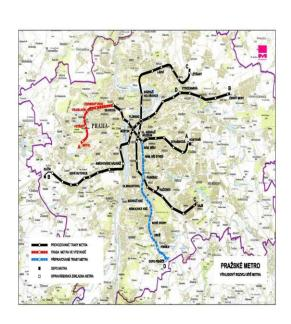
- Extension of public transport network
- Decreasing of individual vehicles
- Clean vehicles
- Regulation of parking
- Cycle sharing and infrastructure
- Pedestrian infrastructure



Extension of public transport network

- New metro (underground) line D
- Prague Integrated Transport (commuting from Central Bohemia region)






Decreasing of personal vehicles

Setting up parking zones

P+R parking facilities





Cycle and Pedestrian infrastructure

- Development of the cycle paths system
- Increasing of the urban road safety
- Opening new areas for pedestrians







Profit for environment

- 2050 Energy Strategy European Union
- Reducing greenhouse gas emissions
- Better quality of life





Sustainable Urban Mobility Plan

- The balanced and integrated development of all modes
- Public transport
- Walking and cycling
- Intermodality
- Urban road safety
- Road transport (flowing and stationary)
- Urban logistics
- Mobility management
- Intelligent Transport Systems





Marketa Svecova

E-mail: marketa.svecova@praha.eu

www.praha.eu

