Webinar on Urban Planning under the Park City Initiative
20-21 May 2021

The Flower Market and Shared Vegetable Fields

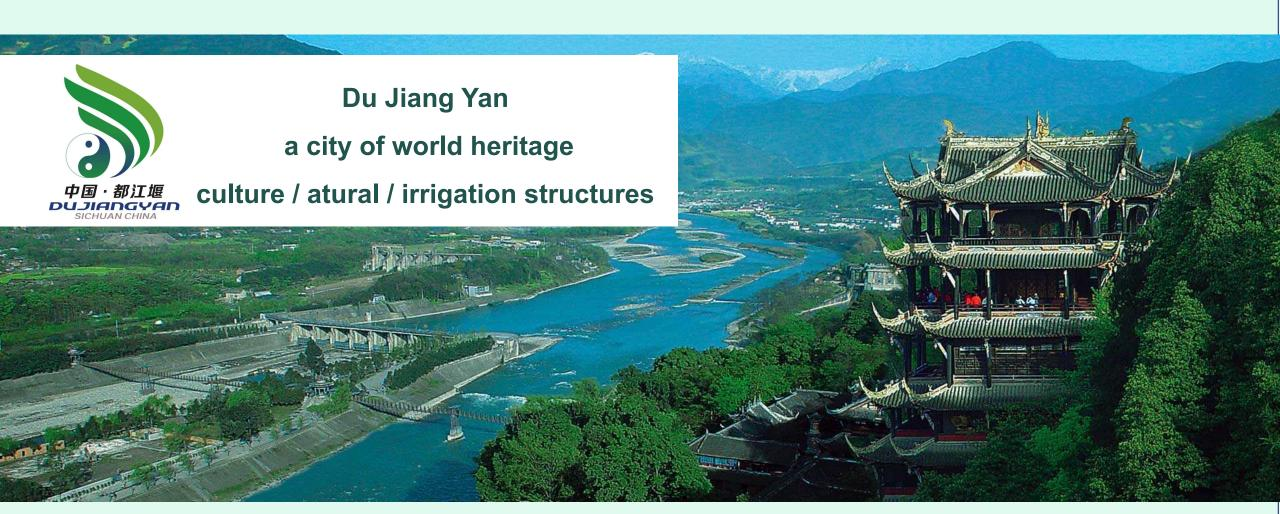






Background













World Culture Heritage

Mount Qingcheng

World Natural Heritage
Sichuan Giant Panda Sanctuaries

World Heritage Irrigation Structures

Dujiangyan irrigation system



Pingyi Community

located in old town and

next to the Dujiangyan irrigation system

Area: 0.45km²

Population:5800

Residents live in scattered settlements











Before the project

idel assest

overgrown by weeds

poor environment

residents'will to change





Problems



lack a sense of belonging & distant neighborly relations







> more than 300 suggestions from residents

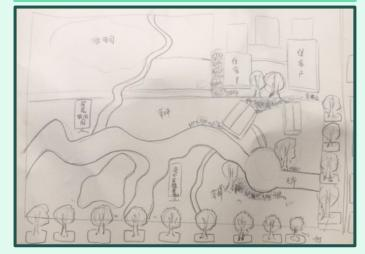








the draft design



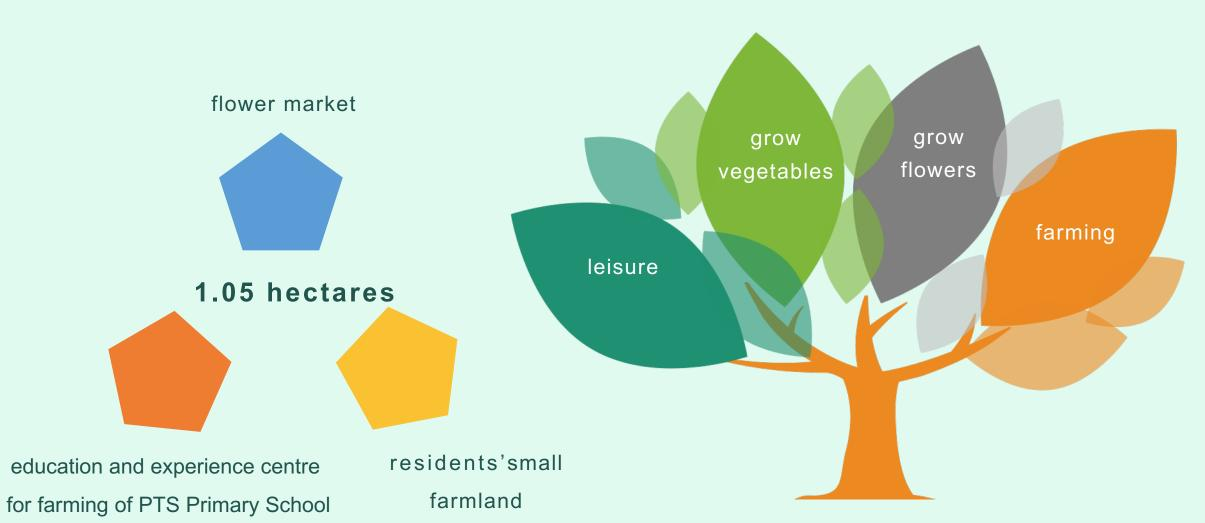
the second draft



final design



> The residential committee hired community planners to design and asked for residents' opinions





About the Project





flower market





> The community invited florists to run the flower market, and encouraged the engagement of residents and businesses.





flower market



➤ Li Jianguo, nearly 80, donated two Cycas revoluta that he had planted more than a decade ago.





before and after



once a smelly garbage dump now a fragrant garden





flower market







2

education and experience centre for farming of PTS Primary School



Paotongshu Primary School uses the education and experience centre to develop students' practical skills.

education and experience centre for farming of PTS Primary School



the school partnered with the community to set up an education and experience centre for farming, and organized regular students'activities.



resident'small farmland









- qualified households can grow plants after an open selection
- > set up a planting association





before and after



a wastelandturned intoa green farmland

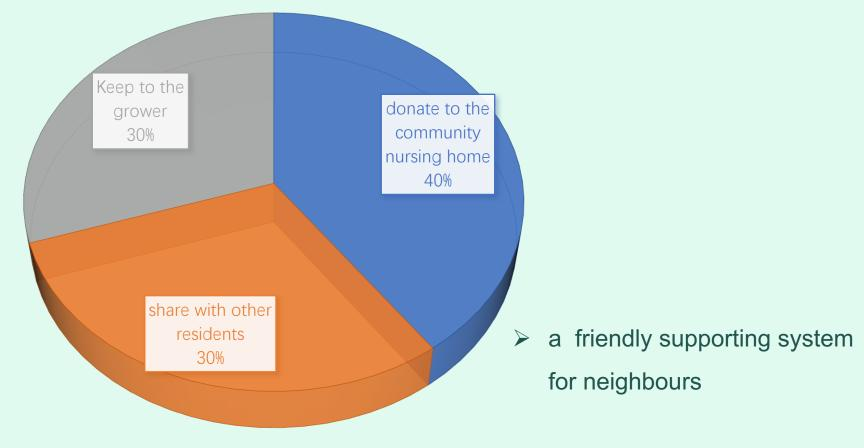






resident'small farmland

DISTRIBUTION OF HARVESTED VEGETABLES









Results



Joint Effort

Shared Community

The Flower Market and Shared Vegetable Fields









Webinar on Urban Planning under the Park City Initiative

Many media covered our story



都江堰市灌口街道的红庙巷地块,呈现在 眼前的是绿意如织的草坪、层次丰富的绿

植还有色彩斑斓 的面貌,摇身-元。



"以前这里就是 打围起来的, 临 在拆除了违法建 了绿草地。"说

"以前这里就是乩石堆,围墙也是用铁皮 打围起来的,临街这一面也是脏乱差,现在 拆除了违法建设,这块荒地也被打造成了绿 草地。"说起这个变化,家住附近的灌口街道 平义社区居民刘亚辉表示很满意。



居民口中这个曾经"脏乱差"的地块就位于 灌口街道红庙巷,属地震拆危地块。紧邻城 区主干道蒲阳路,周边还有多个居民小区。 闲置近十年后,该地块不仅成了当地的卫生 死角,也成了安全隐患地。今年初,该地块 被纳入"两拆一增"行动的重点整治范围。拆除 有碍空间开放的围墙,按照临时景观小广场 标准实施"增绿"改造。









Webinar on Urban Planning under the Park City Initiative
20-21 May 2021

THANKS

